

- Questions to think about...
- What are your concerns about climate impacts?
- Who is your go-to climate resource?



National Oceanic and Atmospheric Administration | National Centers for Environmental Information

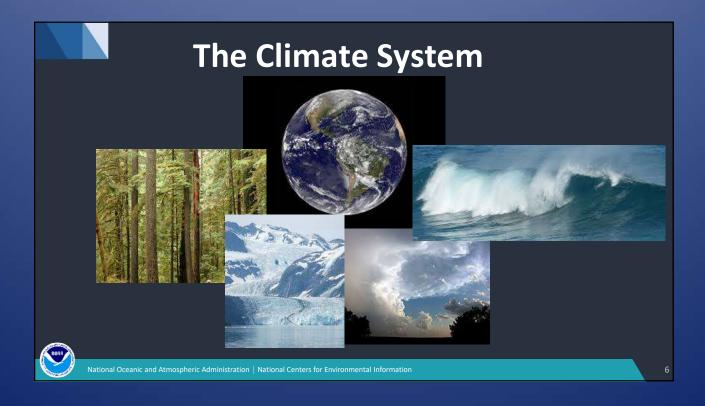
Climate Basics

- The climate system
- •Climate vs. Weather
- Climate variability and climate change
- Climate change and disaster risk in Region X



National Oceanic and Atmospheric Administration | National Centers for Environmental Information

.





Weather vs Climate

- Weather refers to variations in the atmosphere for minutes to days (AMS Glossary)
- Climate is what you expect, weather is what you get



National Oceanic and Atmospheric Administration | National Centers for Environmental Information



Climate Variability

- Natural changes in climate that fall within the observed range of extremes for a particular region (USGCRP 2017)
- The "wiggles" in climate conditions



National Oceanic and Atmospheric Administration | National Centers for Environmental Information

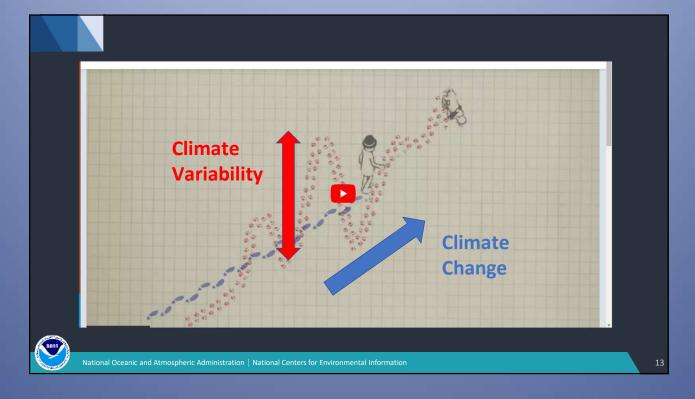
What is "climate change"?

Changes in average weather conditions that persist over multiple decades or longer (USGCRP 2017)



National Oceanic and Atmospheric Administration \mid National Centers for Environmental Information





We manage BOTH climate change and variability

- Weather/climate disaster events include elements of climate variability AND climate change
- "Attribution" can be helpful, but should not be a barrier for planning
- Past variability can be a good test of RESILIENCE in the face of future change



National Oceanic and Atmospheric Administration | National Centers for Environmental Information

Climate change in the Pacific Northwest and Alaska

- Warming
- Sea level rise
- · More frequent/intense heavy precipitation
- Less snow that melts earlier
- More intense drought impacts
- · Loss of sea ice
- Loss of permafrost
- · More frequent/intense wildfire



lational Oceanic and Atmospheric Administration \mid National Centers for Environmental Information

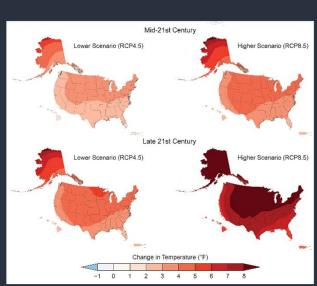
11

Warming



Observed change for 1986–2016 relative to 1901–

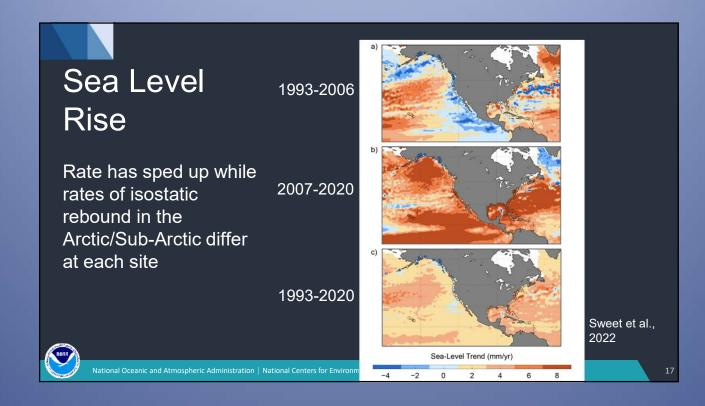
- Across the PNW and Alaska, we've warmed since the early 20th century
- Future warming anticipated to be larger and more rapid
- Warming expected to be largest/fastest in the Arctic

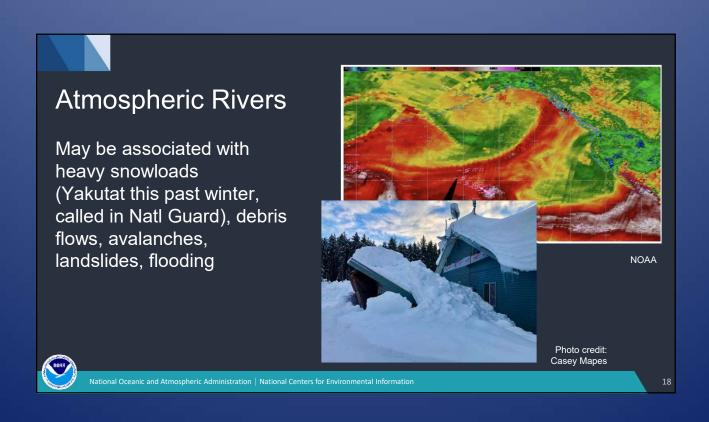


4th National Climate Assessment (2017)



National Oceanic and Atmospheric Administration | National Centers for Environmental Information



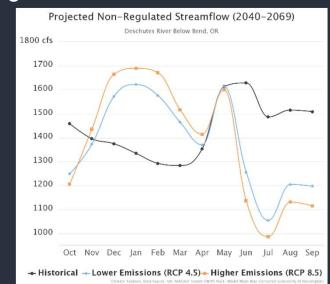




Hydrological Change in the Pacific Northwest

For snowmelt driven watersheds:

- More precipitation falls as rain in the fall and winter
 → less snowpack but more streamflow
- The small snowpack leak to less summer streamflow
- The peak streamflow shifts earlier in the water year



https://climatetoolbox.org/tool/Future-Streamflows



itional Oceanic and Atmospheric Administration | National Centers for Environmental Information

1

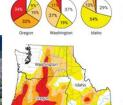
Drought ds can

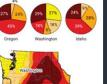
Impacts of dry periods can be exacerbated by warming

Some areas of the Pacific Northwest are experiencing multi-year drought events



Impacts of sawfly outbreak 2018-2019, Alaska Photo by Elizabeth Graham/U.S. Forest Service





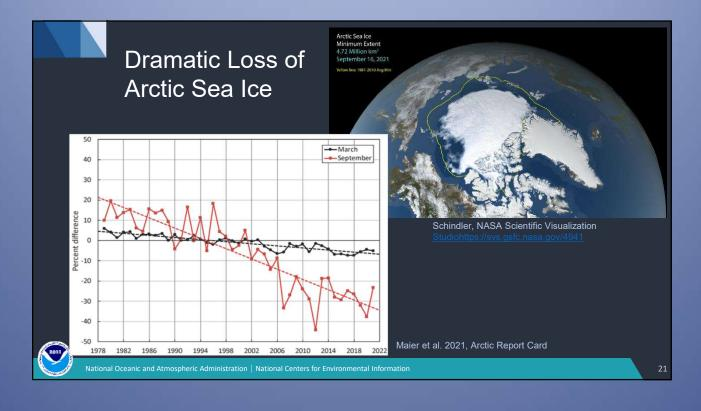
Intensity

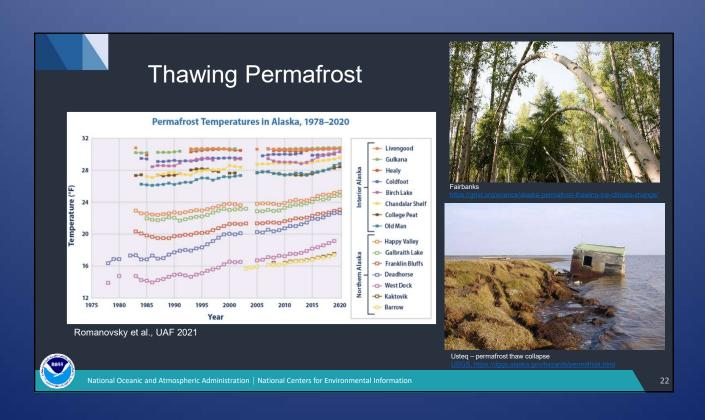
None
D0: Abnormally Dry
D1: Moderate Drought

Bumbaco et al, 2022 2021 Pacific Northwest Water Year Impacts Assessment

NOAR

National Oceanic and Atmospheric Administration | National Centers for Environmental Information





Growing threats from wildfire Wildfires with Climate Change without Climate Change Has Increased Wildfire Increased Wildfire Increased Wildfire NCA, 2017; adapted from Abatzoglou and Williams 2016 National Oceanic and Atmospheric Administration | National Centers for Environmental Information | National Centers for Environmenta



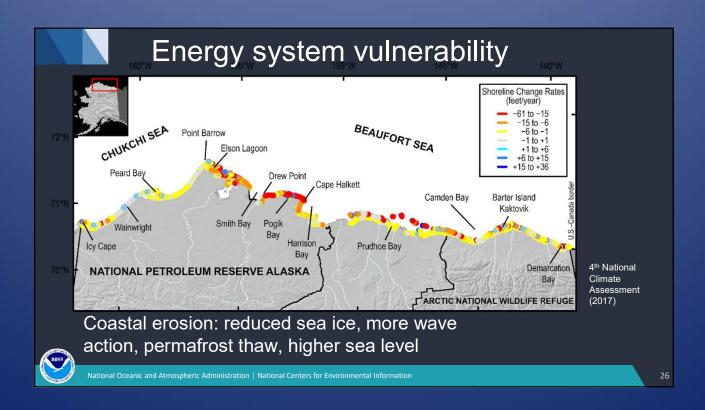
Linking climate change to disaster risk*

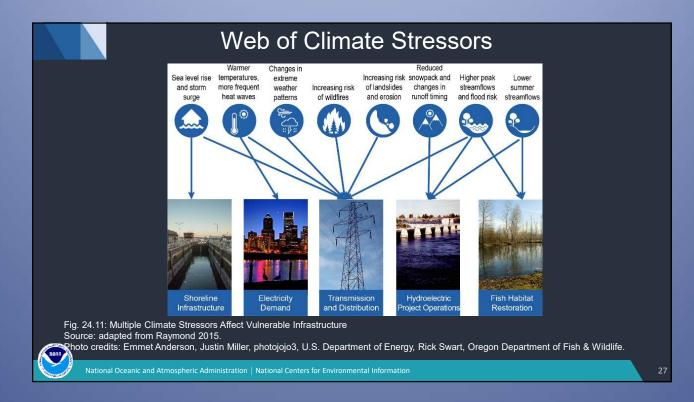
- Infrastructure impacts
- · Human health impacts
- · Agricultural and ecological impacts
- Cultural impacts
- Equity consideration

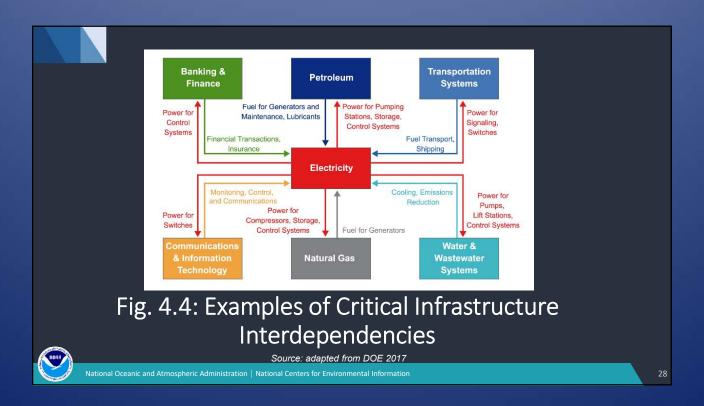
*NOT a comprehensive inventory of risks!

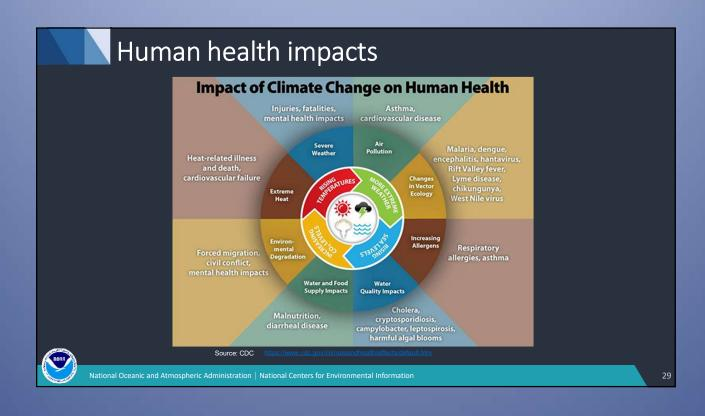


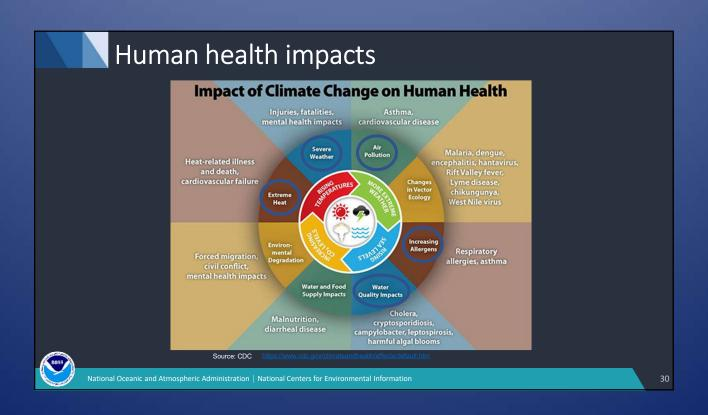
National Oceanic and Atmospheric Administration \mid National Centers for Environmental Information











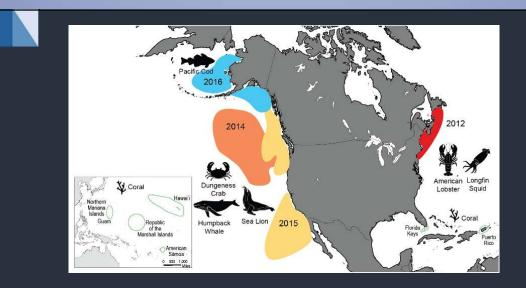



Fig. 9.3: Extreme Events in U.S. Waters Since 2012

Source: Gulf of Maine Research Institute

National Oceanic and Atmospheric Administration | National Centers for Environmental Information



Cultural Resources

- Landscapes, flora, and fauna have cultural and historical significance
- For indigenous communities, identity and existence are threatened



Fig. 24.9: Pacific Salmon and the Identity and Culture of Northwest Tribes



ational Oceanic and Atmospheric Administration | National Centers for Environmental Information

3



Fig. 14.2: Vulnerable Populations

National Oceanic and Atmospheric Administration | National Centers for Environmental Information



What to do with all this "bad news?"

- The risk landscape is changing...
 "The future ain't what it used to be"
- Decisions about mitigation and recovery reduce or amplify risk
- Take a systems approach land use, infrastructure, resource use, economic development, and equity are interconnected
- Capacity matters Make it someone's job!



National Oceanic and Atmospheric Administration | National Centers for Environmental Informatio

3

Thank you!

Feel free to reach out with questions or comments:

Joe Casola

Joseph.casola@noaa.gov

For images and background information:

https://nca2018.globalchange.gov/



National Oceanic and Atmospheric Administration | National Centers for Environmental Information



